Brian Garcia

PhD Planning Studies MSc International Planning MArch in American Urbanism M Public Art Studies BA Architecture BA Art Practice

Portfollo

brianpgarcia@berkeley.edu 323 599 6926



Index

04



Master Planning & Architecture

13



Architecture

09





Master Plans

14

Town Center Design

10

15



Design Standards & Wayfinding



Mapping

12







17

11



Sketches



Architectural Design



Project List

Urban Design & Architecture

A Life of Art and Culture Raisina Residential Deveopment Gurgaon, India

Project Manager and Lead Designer

Aedas Landscape and Urban Design Hong Kong

Led an international team of architects, landscape architects and urban designers through design development to produce a large package of renderings, perspectives, floor plans, sections, elevations, diagrams and housing mix pro forma.

Art including sculpture and paintings were incoporated into the landscape alongside recreational trails, sports and community facilties.

Role: Project Manager and Senior Urban Designer Aedas Urban Design and Landscape Ltd.

Client: Tata





Environmental Analysis







Master Plan













Community Center and Roof Garden

Floor Plans













Ground Floor Plan Two Short Wings Residential Building With Gardens 1st Floor Plan Two Short Wings Residential Building

17th Floor Plan Two Long Wings Residential Plan

Master Plans

School Design in Bangalore, India

Design Standards and Wayfinding

Directional/Wayfinding

STATION DIRECTIONAL Specifications to be provided by Metro Communication

- would be:
- (e.g. Amtrak, Bus Plaza)
- subject to Metro approval]





ELEMENTS / DIRECTIONAL/WAYFINDING / STATION DIRECTIONAL

Town Center Master Plans



Town Center Design for a Large New Township in Chennai, India







Town Center Designer for a New Township in Bangalore, India

Update and Creation of Graphic Design and Construction Standards for LA Metro Including Station Architecture, Kiosks, Public Art and Signage

4.5.2

Within listed information in sign panels, priority

exists dependent on the content. Order of listing

- Connection to Metro service [e.g. Metro Red Line] - Connection to transit service or facility - Exit to Street Name (neighborhood landmarks/

- Emergency Assistance (location of closest point)

← Trains (Platform 2) 🧲 ← Exit 7th St/Figueroa St Information Center

🏠 Trains (Platform 2) 🔵 ▲ Exit 7th/Flower St ·▲ Elevator 🛛 🛃 🛗 → Exit 7th/Hope St

1-6" X 36" (3/4" Redius

0 guage aluminum with pair

efelctive 3M viryl applied to

id Area (Directional/Wayfinding finish [Matthews]. Refelctive 3M viryl applied to fac

Paid Area (Directional/Wayfinding

0 guage aluminum with painted sh (Matthews).

Refelctive 3M virwl applied to fai

aid Area (Directional/Wayfinding

4'-6" X 36" (3/4" Radius) 10 guage aluminum with painted

finish [Matthews]. Refelctive 3M viryl applied to fac

(280) with screened color!

Distribution Area

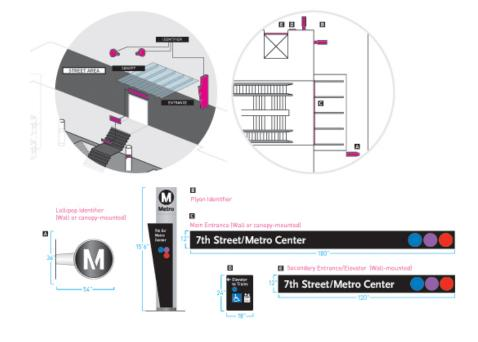
STREET AREA

Identification should be positioned in a location so as to ensure that from all approaches to the station the Identifier is recognizable from a distance.

Canopies are required for all escalators and entrances. They should be contemporary in design, sun-reflective (providing shade) yet permit natural light to shine into the station mezzanine.

The Station Name should be located in a prominent position at the entrance, located in such a manner that it is clearly visible at street level.

All Station Name signs must be reviewed and approved by Metro Creative Services.



STATIONS - RAIL / DISTRIBUTION AREA / STREET AREA

VERSION 1: 07/01/07

METRO SIGNAGE MANUAL @2007 LACMTA

METRO SIGNAGE MANUAL (02007) ACMTA

ZIMAS PUBLIC

City of Los Angeles Department of City Planning

*-::--

Streets Copyright (c) Thomas Brothers Maps, Inc

City of Los Angeles

0.05 Miles

*--<u>``</u>--

Streets Copyright (c) Thomas Brothers Maps, Inc







Project Designer for Mixed-Use Building in South of Market, San Francisco for Brand + Allen Architects **Client:** Catellus

Mapping London Passenger Rail Service Over the Indices of Deprivation

Led the Structural Retrofit of the Frank Lloyd Wright Circle Gallery in San Francisco as Project Designer for Brand + Allen Architects



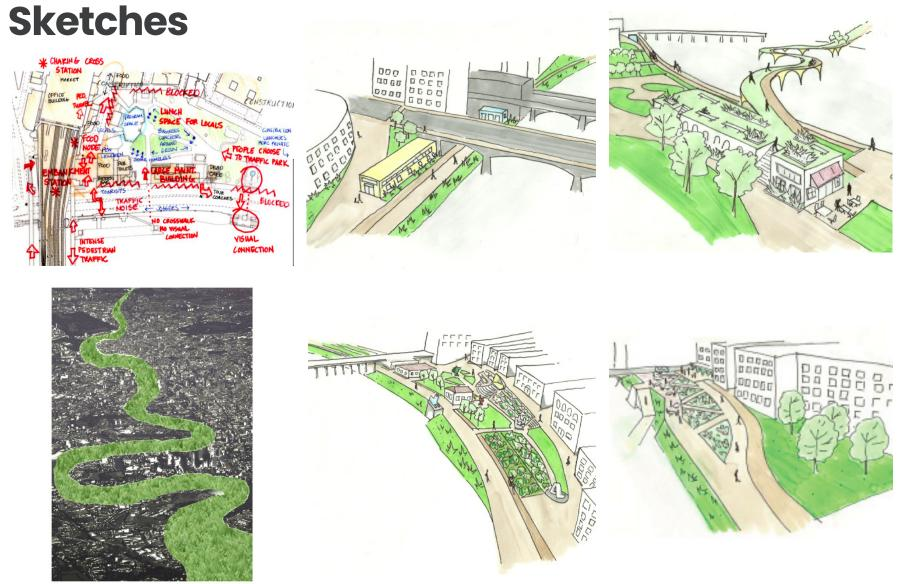
Architecture



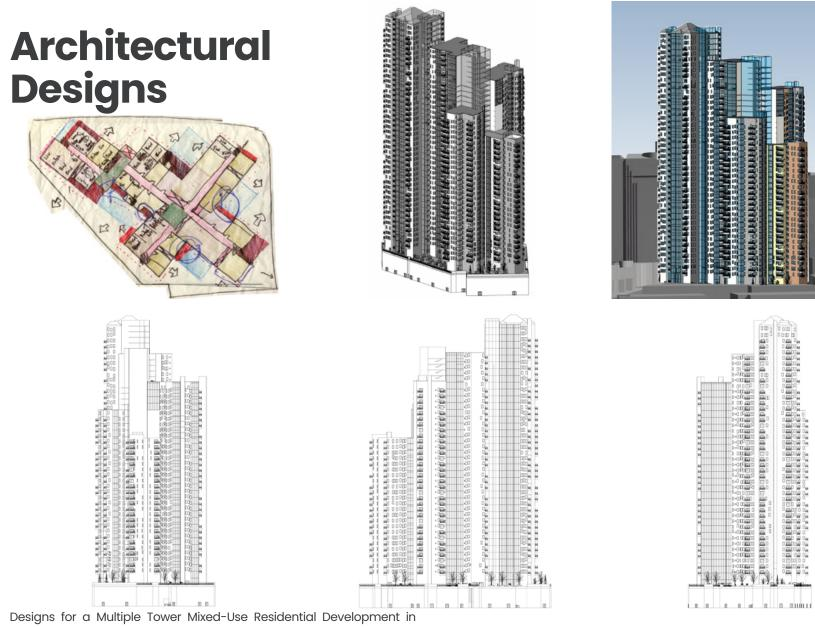




Site Analysis Diagram and Perspectives for London Thames Pedestrian Park and Green Bridge Strategy




London River Greening Strategy Concept Diagram



Downtown Los Angeles

Architectural Designs





FMG Architects Draftsman / De Management /

- Bay Area Rapi
- San Mateo Val -Valley Transpor

-BMW Rusnack

Brand + Allen A Draftsman / Des Management / Marketing Mate

- Prada Tempro - Prada Beverly
- Prada West Co
- Brand + Allen
- Frank Lloyd W
- -Catellus Mixed

Steven Crane ar Draftsman / Des

- MkNight Resid
- Miller Residen

University of So Project Manage - Bloom Walk Pu

Museum of Cor Production Des Process

- Freewaves New Media Art Festival

MacArthur Park LA Metro Station Residential Development

ts	2000	Graduate Research Scholar	2004-2006
Designer / Presentation Drawings / Project		Research / Editing / Fact Checking / Image Collection	
/ Materials-Finishes Selection		-The Big Idea by Scott Johnson	
pid Transit stations		-Ambiguity in Reconstruction by Karen Kenseck	
'alley Transit Facilities			
ortation Authority		Urban Studio	2006
k Westlake California		Designer / Research / Model Maker / Presentation Drawings / Draftsman - E.H.O.P. Case Study for Affordable Housing	
Architects	2001	- 6012 Tampa Avenue Townhouses	
Designer / Presentation Drawings / Project			
/ Facade Testing-Presentation / Public Relations-		L.A. Metro Transportation Authority Jan 2	2007 - Feb 2008
aterials / Graphic Design		Designer / Assistant / Project Management / Graphic Design /	
rorary Store, Beverly Hills		Presentation Drawings	
y Hills Store		- Signage and Graphic Standards	
Coast Headquarters San Francisco		- Design Guidelines	
n Portfolio		- Exposition Line Installations	
Wright Circle Gallery Retrofit			
ed Use Urban Housing San Francisco		5	.008 - Nov 2008
		Project Manager / Urban Designer / Architectural Design	er
	nmer 2003	- Raisina Residential Development	
Designer		- Gornyi Sadovad Town Center	
sidence Remodel		- Chennai Recreation Zone and Town Center	
nce Remodel		- Bangalore Town Center	
		- Puteri Harbour Residential Development	
Southern California Aug 2003 -	- May 2004	- Srishti Residential Development	
gement / Selection Process		- Atharva Residential Development	
Public Art Projects 1 - 2		- Navodaya Residential Development	
ontemporary Art	2004	Department of City Planning, City of Los Angeles Jan 200	9 - May 2009
esign / Curation / Project Management / Selection		- Design Guidance, Broadway Historic District	,
		- Design Guidance, Small Lot Subdivision Policy	
lew Media Art Festival		- *	

University of California Los Angeles 2012 Institute of the Enviornment and Sustainability Research on Life Cycle Analysis of Environmental Impacts of Passenger Rail

Los Angeles Metropolitan Transportation Authority2013Funded my Research on Place and Public TransportSite Surveys of Station AreasCollaborated on Environmental InitiativesSite Surveys of Station Areas

University of Hong Kong 2014 Site Analysis and Qualitative Research Concerning the MTR Passenger Rail System

University College London 2013 - 2016

- Sustainable Cities Programs in Higher Education
- Coffee Shops and Sustainability on London High Streets

Cal Poly Pomona 2019 - Present

- Potential of Accessory Dwelling Units for Southern California Association of Governments
- Housing for the Homeless
- Curriculum Redesign
- Gold Line Foothill Extension Demographic Research
- Urban Design in Europe for Good Cities and Better Lives in California